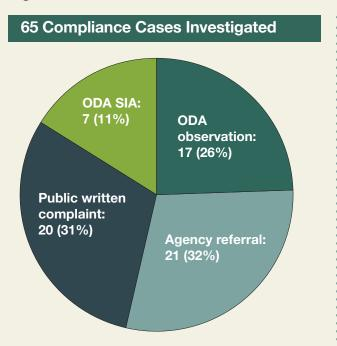
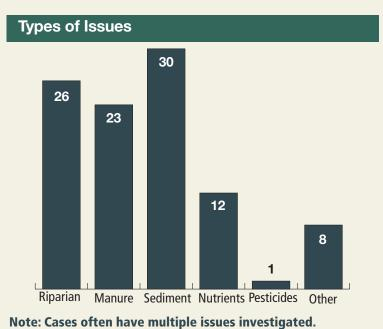
Oregon Agricultural Water Quality 2019 Compliance Program Report



The purpose of the Agricultural Water Quality Program is to prevent and control water pollution from agricultural activities and to help achieve water quality standards. The Oregon Department of Agriculture (ODA) conducts investigations to determine compliance with agricultural water quality regulations.






Compliance Actions Issued

From 1998 through 2019, ODA issued 1,342 compliance actions.

2019 Compliance Actions



ODA's 111 site inspections resulted in 98 compliance actions. These totals include new cases and follow-up investigations for all open cases.

Pre-Enforcement Actions	2019	1998- 2019
*In Compliance (initiated in 2004)	31	468
** Water Quality Advisory	58	507
** Fix-it Letter (initiated in 2012)	6	64
**Letter of Warning (discontinued in 2017)	-	250

Enforcement Actions	2019	1998- 2019
Notice of Noncompliance	2	37
Civil Penalty	1	13
Settlement Agreement	0	3

^{*} Property was in compliance with water quality regulations at the time of the site visit.

1

^{**} Pre-enforcement notification indicating conditions on property may not be consistent with water quality regulations.

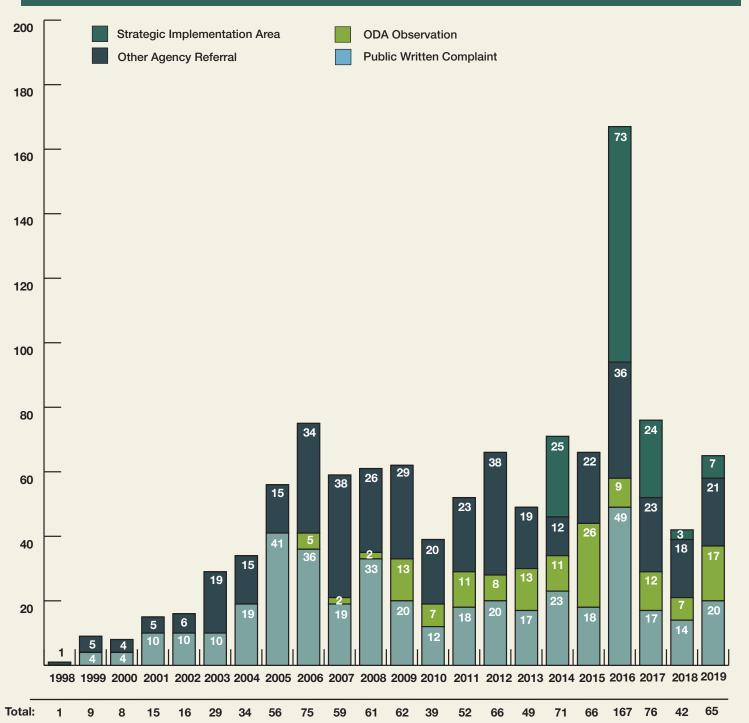
Oregon Agricultural Water Quality 2019 Compliance Program Report



From the beginning of the Agricultural Water Quality Program in 1998 through 2019, ODA has initiated a total of 1,118 compliance investigations on agricultural lands. ODA has worked in 34 Strategic Implementation Areas (SIAs) since the program's inception in 2014.

The number of SIA cases initiated in 2014, 2016, and 2017 are more than in 2018 and 2019 because of changes in the SIA process. In 2014, 2016, and 2017 an investigation was initiated on all properties of concern for tracking purposes; many of these properties did not result in an on-site investigation after additional information was obtained. Starting in 2018, ODA only initiated investigations for properties that required an on site investigation.

Compliance Investigations Initiated Per Year



Management Area Cases **Inland Rogue** 10 10 Molalla/Pudding/French Prairie/ **North Santiam** Southern Willamette Coos-Coquille **Lower Willamette North Coast** Tualatin Clackamas **Curry County** Klamath Headwaters **Lower John Day** Malheur Mid-Coast **Middle Deschutes** Middle Willamette **Sandy Subbasin South Santiam** Umatilla **Umpqua Upper Deschutes Upper Grande Ronde Upper Willamette and Upper Siuslaw** Willow Creek **Burnt River** 0 0 **Crooked River Goose and Summer Lakes** 0 0 **Greater Harney** 0 **Hood River** 0 **Lost River Lower Deschutes** 0 Middle John Day North and Middle Forks John Day 0 Owyhee 0 Powder-Brownlee 0 U. Mainstem and S. Fork John Day

Walla Walla

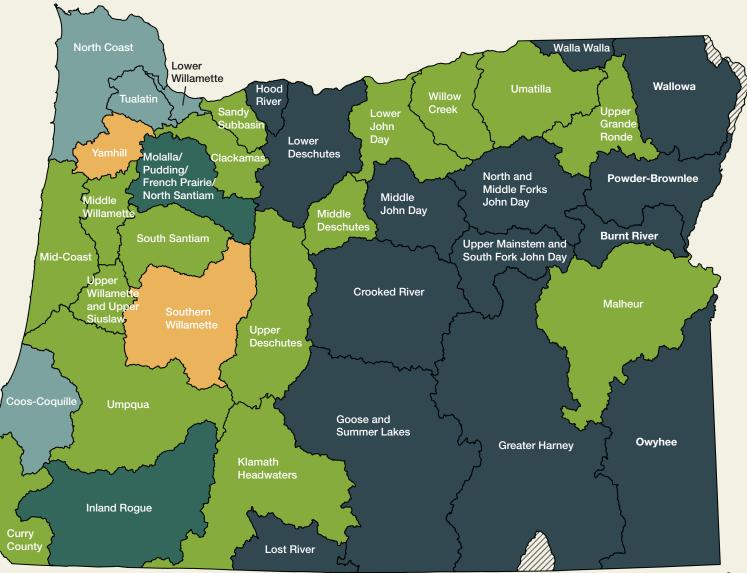
Wallowa

0

Oregon Agricultural Water Quality 2019 Compliance Program Report



CASES BY MANAGEMENT AREA: 2019



Management Area Cases Molalla/Pudding/French Prairie/ 155 **North Santiam** 110 **Inland Roque** Yamhill 110 Tualatin Clackamas Middle Willamette North Coast **Lower Willamette South Santiam Mid-Coast Upper Willamette and Upper Siuslaw Umpqua Basin Upper Deschutes** 30 Coos-Coquille Sandy Subbasin **Southern Willamette Lower Deschutes Hood River** 18 Upper Grande Ronde 10 **Crooked River** 9 9 Umatilla Malheur 8 Middle Deschutes 8 8 Powder-Brownlee Walla Walla 8 **Curry County** U. Mainstem and S. Fork John Day 5 Klamath Headwaters 4 Wallowa 4 **Goose and Summer Lakes** 3 3 Middle John Day 3 North and Middle Forks John Day **Burnt River** 2 **Greater Harney Basin** 2 **Lost River Subbasin** 2 2 **Lower John Day** Owyhee Willow Creek

Oregon Agricultural Water Quality 2019 Compliance Program Report



CASES BY MANAGEMENT AREA: 1998-2019

