

Boardman to Hemingway Transmission Project Request for Amendment 1

Figure 4-1 RFA1 Site Boundary Changes

Little Juniper Canyon
Morrow County

Map 1

Project Features

New RFA1 Site Boundary

Site Boundary Approved in Site Certificate

Transmission Centerline (Revised Alignment)

Access

Existing Road, Substantial
Modification, 21-70%
Improvements

New Road, Bladed

New Road, Primitive

Work Areas

Pulling and Tensioning

Structure Work Area

Important Siting Constraints and Other Features

20-ft Contours

--- Stream

— Public Roads

Land Status

Private

Notes:

Not intended for construction or any uses other than intended purpose.

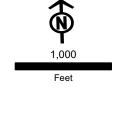
Project features current as of March 9, 2023.

Data Source(s):

BLM, Esri, NPS, ODOT, USGS, Velocity

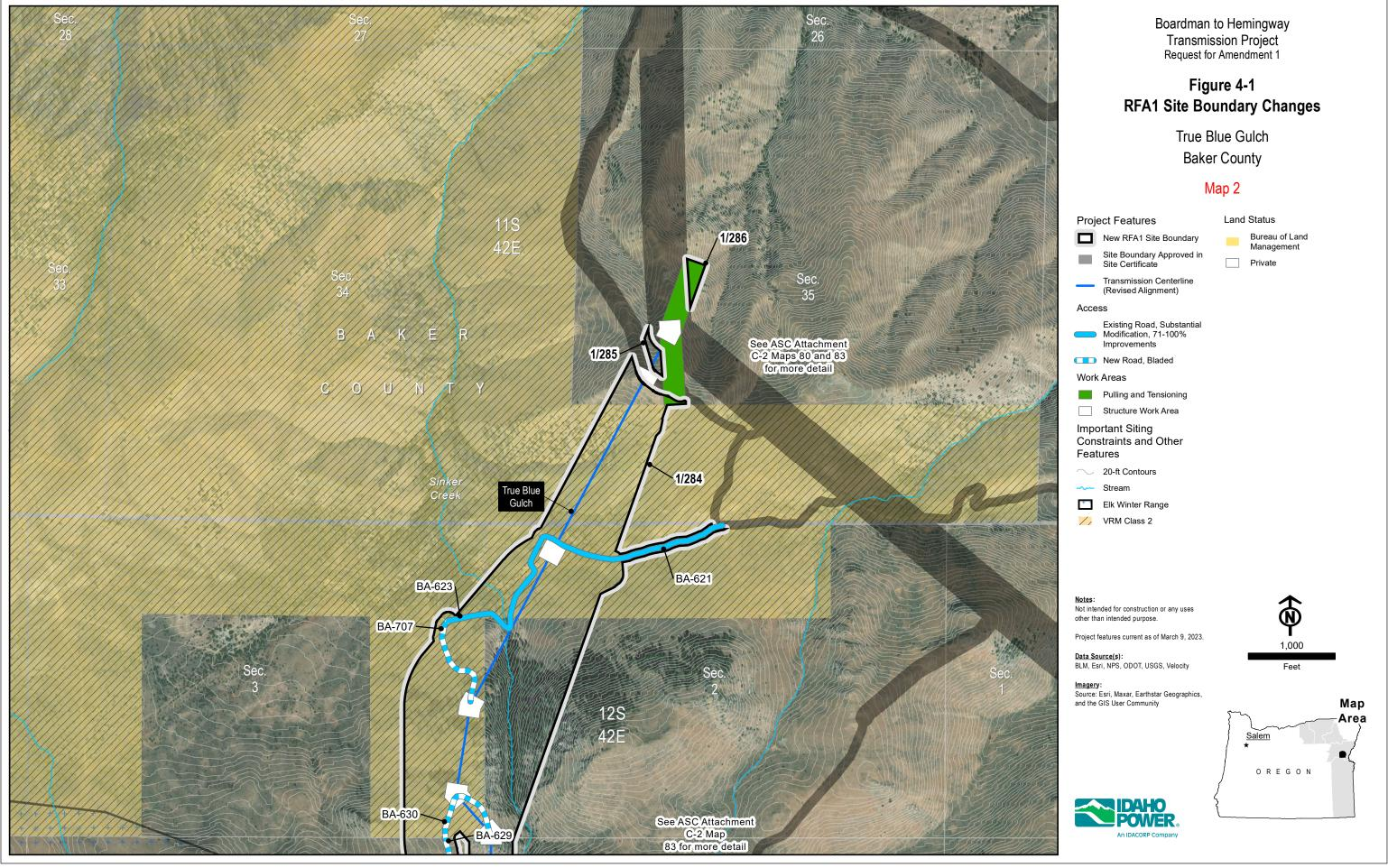
Imagery:

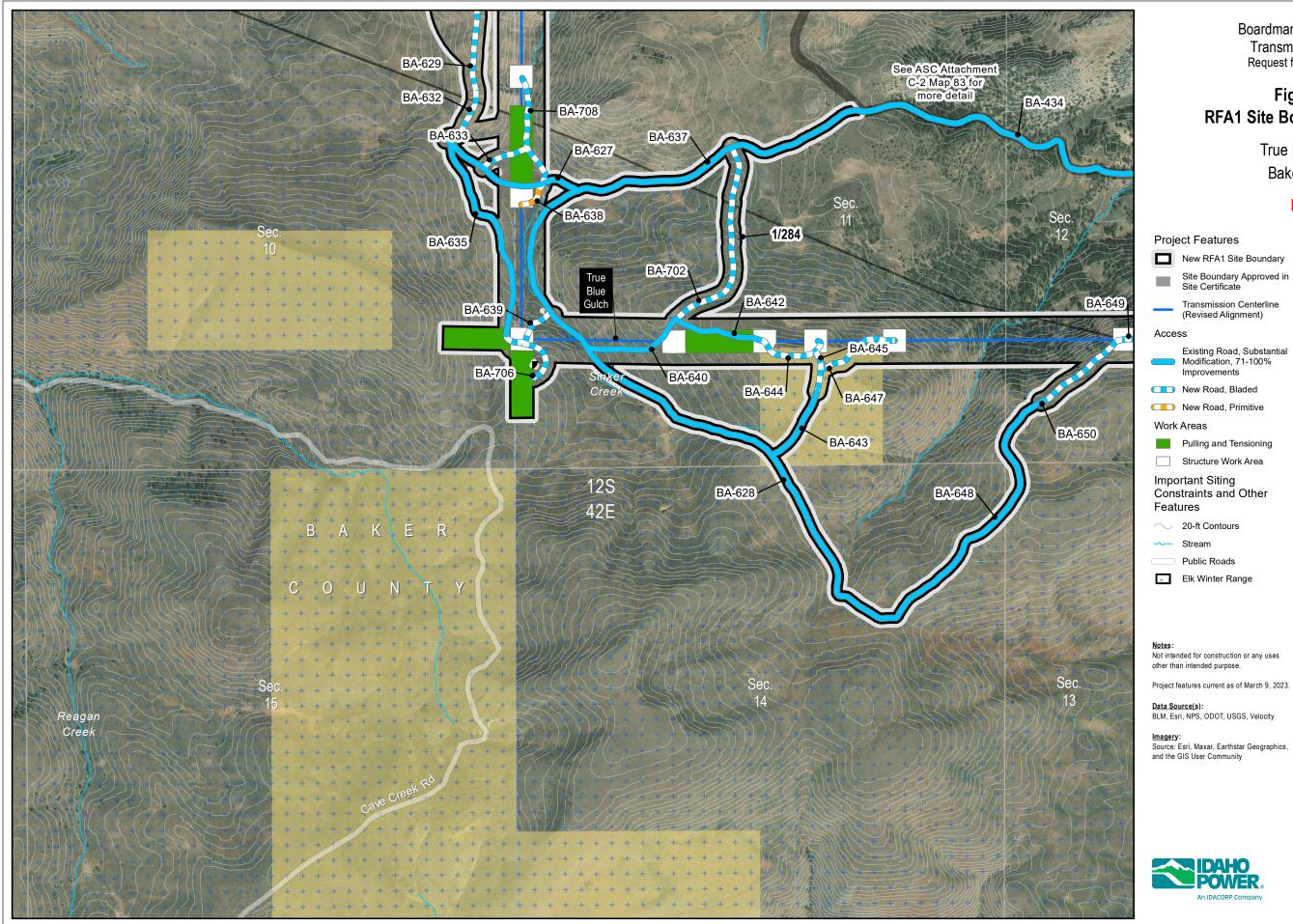
Source: Esri, Maxar, Earthstar Geographics, and the GIS User Community











Boardman to Hemingway Transmission Project Request for Amendment 1

Figure 4-1 RFA1 Site Boundary Changes

True Blue Gulch
Baker County

Map 3

eatures

RFA1 Site Boundary
Soundary Approved in Certificate
smission Centerline sed Alignment)

Ing Road, Substantial fication, 71-100% overnents

Road, Bladed

Road, Primitive
Sig and Tensioning ture Work Area

Siting ts and Other

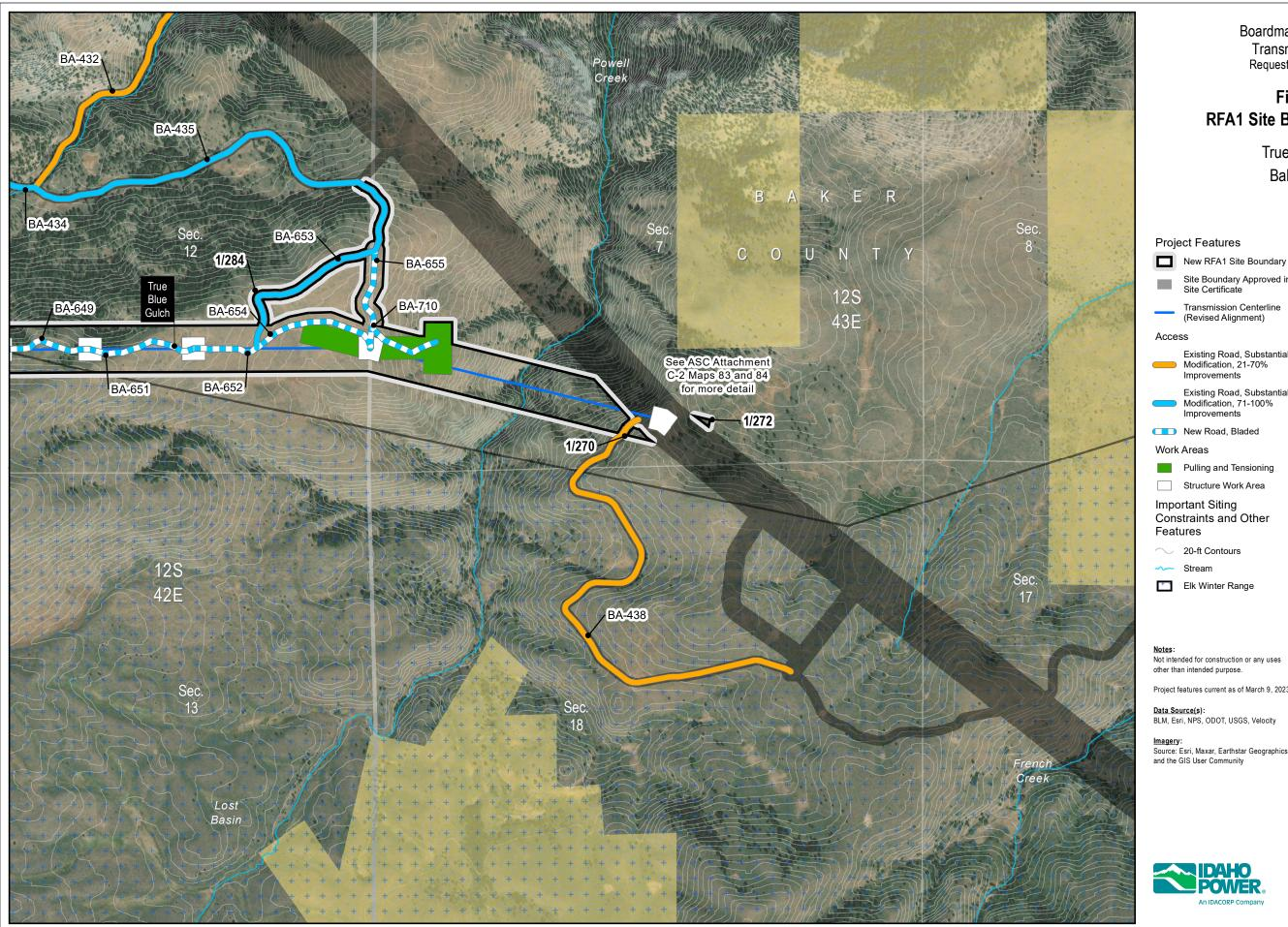
Contours

In Conto



1,000

Feet

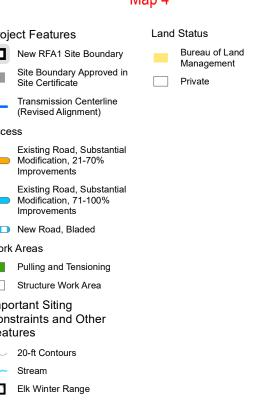


Boardman to Hemingway Transmission Project Request for Amendment 1

Figure 4-1 **RFA1 Site Boundary Changes**

True Blue Gulch **Baker County**

Map 4



Not intended for construction or any uses other than intended purpose.

Project features current as of March 9, 2023.

BLM, Esri, NPS, ODOT, USGS, Velocity

Source: Esri, Maxar, Earthstar Geographics, and the GIS User Community



1,000

Feet



